

REVIVING HISTORIC MINING CAMPS IN NORTH AMERICA

INVESTOR PRESENTATION - APRIL 2025



CAUTIONARY STATEMENTS



CAUTIONARY STATEMENT REGARDING FORWARD-LOOKING INFORMATION

Certain statements contained in this presentation (this "Presentation") may be deemed "forward-looking statements" within the meaning of applicable Canadian securities legislation (together, "forward-looking statements"). These forward-looking statements, by their nature, require Osisko Development Corp. ("Osisko Development") to make certain assumptions and necessarily involve known and unknown risks and uncertainties that could cause actual results to differ materially from those expressed or implied in these forward-looking statements. Forward-looking statements are not guaranteed, "intend", "estimate", "continue", or the negative or comparable terminology, as well as terms usually used in the future and the conditional, are intended to identify forward-looking statements.

Information contained in forward-looking statements is based upon certain material assumptions that were applied in drawing a conclusion or making a forecast or projection, including the assumptions, qualitions and limitations relating the high-priority target drilling; the shovel ready status of the Cariboo Gold Project; the utility of modern exploration techniques; the potential for parallel high-grade gold fissure zones; the potential; the ability of the Company to complete the OFS and the scope, results and timing of thereof; progress in respect of pre-construction activities at Cariboo; the potential for unknown mineralization or to explore the OFS and the scope, results and timing of thereof; progress in respect of pre-construction activities at Cariboo; the potential for unknown mineralizations; the timing and status of permitting; the results of ongoing stakeholder engagement; the capital resources available to Osisko Development; the ability of the Company to obtain future financing and the terms of such financing; management's perceptions of historical trends, current execute the significance of historic data, including the significance of the district hosting past producing miners; future mining activities; the potential of high grade gold mineralization on Trixie and Cariboo; the results (if any) of unknown to define and expanding and mineral resources; the ability of exploration work (including drilling) to accurately predict mineralization; the ability to generate additional drill targets; the ability of management to understand the geology and potential of the Company's properties; the timing and ability of the Company to expand mineral resources bely not current mineral resources bely not complete upgrades to the mining and mill infrastructure at Trixie (if at all); continuation of the mining and ability of the Company to ramp up processing capacity at Trixi

Material assumptions also include, management's perceptions of historical trends, the ability of exploration (including drilling and chip sampling assays, and face sampling) to accurately predict mineralization, budget constraints and access to capital on terms acceptable to the Company, current conditions and expected future developments, regulatory framework remaining defined and understood, results of further exploration work to define or exponance, as well as other considerations that are believed to be appropriate in the circumstances. Osisko Development considers its assumptions to be reasonable based on information currently available, but cautions the reader that their assumptions regarding future events, many of which are beyond the control of Osisko Development, may ultimately prove to be incorrect since they are subject to risks and uncertainties that affect Osisko Development and its business. Such risks and uncertainties include, among others, risks relating to capital market conditions and the Company's ability to access capital on terms acceptable to the Company for the contemplated exploration and development at the Company's properties; the ability to continue current operations and nanagement's geological modelling; the ability of exploration activities (including drill results and chip sampling, and face sampling results) to accurately predict mineralization; errors in management's geological modelling; the ability of the Company to obtain required approvals and permits; the results of exploration activities; risks relating to exploration, development and mining activities; the global economic climate; metal and commodity prices; fluctuations in the currency markets; dilution; environmental risks; and community, non-governmental and governmental actions and the impact of stakeholders. While any party may seek to have the decision related to the BC Mines Act permits reviewed by the courts, the Company does not expect that such a review will impact its ability to proceed with the construction a

Readers are urged to consult the disclosure provided under the heading "Risk Factors" in the Company's annual information form for the year ended December 31, 2023 as well as the financial statements and MD&A for the year ended December 31, 2023, which have been filed on SEDAR+ (www.sedarplus.ca) under Osisko Development's issuer profile and on the SEC's EDGAR website (www.sec.gov), for further information regarding the risks and other factors facing the Company, its business and operations. Although the Company's believes the expectations conveyed by the forward-looking statements are reasonable based on information available as of the date hereof, no assurances can be given as to further information, future events or results or otherwise, except as required by law. Forward-looking statements are not guarantees of performance and there can be no assurance that these forward-looking statements will prove to be accurate, as actual results and future events could differ materially from those anticipated in such statements. Accordingly, readers should not place undue reliance on forward-looking statements.

This Presentation does not constitute an offer to sell or a solicitation of an offer to buy any securities in the United States or any other jurisdiction. No securities may be offered or sold in the United States or in any other jurisdiction in which such offer or sale would be unlawful prior to registration under the U.S. Securities Act of 1933 or an exemption therefrom or qualification under the securities laws of such other jurisdiction or an exemption therefrom.

Unless otherwise noted, this Presentation has been prepared based on information available as of April 11, 2025. All currency references are to Canadian dollars, unless specified otherwise.

NON-IFRS MEASURES

ODV used in this Presentation, certain non-IFRS measures including, "all-in sustaining cost" or "AISC" and "total cash cost". All-in sustaining cost per gold ounce is defined as production costs less silver sales plus general and administrative, exploration, other expenses and sustaining capital expenditures divided by gold ounces. Cash costs are a non-IFRS measure reported by ODV on an ounces of gold sold basis. Cash costs include mining, processing, refining, general and administration costs and royalties but excludes depreciation, reclamation, income taxes, capital and exploration costs for the life of the mine. The Company believes that such measures provide investors with an alternative view to evaluate the performance of the Company. Non-IFRS measures on thave any standardized meaning prescribed under International Financial Reporting Standards ("IFRS"). Therefore, they may not be comparable to similar measures employed by other companies. The data is intended to provide additional information and should not be considered in isolation or as a substitute for measures of performance prepared in accordance with IFRS. See the section entitled "Non-IFRS Measures" in the news release of the Company date January 3, 2022 and the Cariboo FS (as defined herein), which are available on SEDAR+ (www.sedarplus.ca) and EDGAR (www.sec.gov) under Osisko Development's issuer profile, and on Osisko Development's corporate website (https://osiskodev.com/cariboo-gold-project/).

CAUTIONARY NOTE TO U.S. INVESTORS

Osisko Development is subject to the reporting requirements of the applicable Canadian securities laws, and as a result, reports information regarding mineral properties, mineralization and estimates of mineral reserves and mineral resources in accordance with Canadian reporting requirements, which are governed by National Instrument 43-101 – Standards of Disclosure for Mineral Projects ("NI 43-101"). NI 43-101 differs significantly from the disclosure requirements of the United States Securities and Exchange Commission (the "SEC") generally applicable to US companies. As such, the information included in this Presentation concerning mineral properties, mineralization and estimates of mineral resources is not comparable to similar information made public by U.S. companies subject to the reporting and disclosure requirements of the SEC.

CAUTIONARY STATEMENTS



CAUTION REGARDING MINERAL RESOURCE ESTIMATES

This Presentation uses the terms measured mineral resources, indicated mineral resources, and inferred mineral resources as a relative measure of the level of confidence in the resource estimate. Readers are cautioned that mineral resources are not economic mineral resources as a relative measure of the level of confidence in the resource estimate. Readers are cautioned that mineral resources are not economic mineral resources and that the economic viability of mineral resources that are not mineral resources that are not mineral resources that are not mineral resources that conditions, legal, title, socio-political, marketing or other relevant issues. However, other than as disclosed in this Presentation, Osisko Development is not aware of any known environmental, permitting, legal, title, socio-political, marketing or other relevant issues that could make a disclosed in the expectation of the estimates of mineral resources disclosed herein. It cannot be assumed that all or any part of an inferred mineral resource will ever be upgraded to the category of indicated mineral resource or measured mineral resource. The mineral resource estimate is classified in accordance with the Canadian Institute of Mining, Metallurgy and Petroleum's CIM Definition Standards on Mineral Resources and Mineral Reserves adopted in 2019 and incorporated by reference into NI 43-101. Under Canadian rules, estimates of inferred mineral resources may not form the basis of feasibility or pre-feasibility studies or economic studies except for a preliminary economic assessment as defined under NI 43-101. Readers are cautioned not to assume that further work on the stated resources will lead to mineral reserves that can be mined economically.

CAUTION REGARDING TEST MINING WITHOUT FEASIBILITY STUDY

The Company cautions that its prior decision to commence small-scale underground mining activities and batch vat leaching at the Trixie test mine was made without the benefit of a feasibility study, or reported mineral resources or mineral reserves, demonstrating economic and technical viability, and, as a result there may be increased uncertainty of achieving any particular level of recovery of material or the cost of such recovery. The Company cautions that historically, such projects have a much higher risk of economic and technical failure. Small scale test-mining at Trixie was suspended in December 2022, resumed in the second quarter of 2023, and suspended once again in December 2023. If and when small-scale test-mining recommences at Trixie, there is no guarantee that production will continue as anticipated or at all or that anticipated production costs will be achieved. The failure to continue production may have a material adverse impact on the Company's cash flow and potential profitability. In continuing operations at Trixie after closing, the Company has not based its decision to continue such operations on a feasibility study, or reported mineral resources or mineral resource

BURGIN HISTORIC RESOURCE

The past producing Burgin mine, previously operated by Kennecott until 1978, has potential for a significant silver-lead-zinc-gold deposit. The historic resource as outlined in the technical report entitled "Technical Report in the Burgin Extension Deposit - Preliminary Economic Assessment, Burgin Project, East Tintic Mining District, Utah County, Utah, USA" dated December 2, 2011 (effective date November 17, 2011) which was prepared for Andover Vender Gandous Vender

SCIENTIFIC AND TECHNICAL INFORMATION

The scientific and technical information in this Presentation relating to the Cariboo Gold Project is supported by a technical report entitled "NI 43-101 Technical Report – Feasibility Study for the Cariboo Gold Project" and dated January 12, 2023 (with an effective date of December 30, 2022), which was prepared for Osisko Development by BBA Engineering Ltd. with contributions from several independent consulting firms, including Firms, includin

Scientific and technical information relating to the Tintic Project and the updated mineral resource estimate for the Trixie deposit (the "2024 Trixie MRE"), and the assumptions, qualifications and limitations thereof, is supported by the technical report titled "NI 43-101 Technical Report, Mineral Resource Estimate for the Trixie Deposit, Tintic Project, Utah, United States of America" and dated April 25, 2024 (with an effective date of March 14, 2024), prepared for the Company by independent representatives of Micon International Limited, being William Lewis, P. Geo, and Alan J. San Martin, MAusIMM(CP) (the "Tintic Technical Report"). Reference should be made to the full text of the Tintic Technical Report, which was prepared in accordance with NI 43-101 and is available electronically on SEDAR+ (www.searplus.ca) and on EDGAR (www.sea.gov) under Osisko Development's issuer profile and on the Company's website at www.sea.gov). The 2024 Trixie Poposit, Tintic Project, Utah, United States of America" dated January 27, 2023 (with an effective date of January 10, 2023) (the "2023 Trixie MRE").

The scientific and technical information in this Presentation relating to the San Antonio Project is supported by the technical report entitled "NI 43-101 Technical Report for the 2022 Mineral Resource Estimate on the San Antonio Project, Sonora, Mexico" and dated July 12, 2022 (with an effective date of June 24, 2022) prepared for Osisko Development by Micon International Limited (the "San Antonio Technical Report"). Each author of the San Antonio Technical Report is a 'qualified person" within the meaning of NI 43-101 and considered to be "independent" of Osisko Development for purposes of Section 1.5 of NI 43-101. Please see the full text of the San Antonio Technical Report is available on SEDAR+ (https://osiskodev.com/san-antonio/ and EDGAR (www.sec.gov) under Osisko Development's issuer profile, and on Osisko Development's corporate website (https://osiskodev.com/san-antonio/).

QUALIFIED PERSONS

Daniel Downton, P.Geo., Chief Resource Geologist of Osisko Development Corp., a "qualified person" within the meaning of NI 43-101, has reviewed and approved the scientific and technical information contained herein.

ABBREVIATIONS AND UNITS OF MEASUREMENT

In this Presentation, the Company uses certain abbreviations, including: measured and indicated ("M&I"), million ("M"), thousand ("k"), troy ounces ("oz"), grams per tonne ("g/t"), gold ("Au"), silver ("Ag"), copper ("Cu"), lead ("Pb"), zinc ("Zn").

INVESTMENT HIGHLIGHTS





Past-Producing Advanced Brownfield Projects in Tier 1

Jurisdictions

Assets located in North America with access to existing infrastructure benefitting from grid power and skilled labor pools



Advancing the Fully-Permitted

Cariboo Gold Project in Canada

Feasibility production ~164 kozpa (peak >220 kozpa) over 12-year LOM; C\$502M NPV_{5%} and 20.7% IRR; 2.0 Moz Reserves¹



Project in Utah, USA

Fast-tracking Trixie high-grade gold discovery while advancing prospective Cu-Au-Mo porphyry, epithermal and CRD exploration targets



World-class Team Led by CEO Sean Roosen with Strong Focus on Sustainable Mining

Successfully discovered, developed and operated Canadian Malartic, one of the world's largest gold mines



Large, Highly-Prospective

Exploration Properties in North America

Land package at Cariboo Gold Project alone exceeds the entire footprint of the prolific Val d'Or Mining Camp

Building Toward Becoming a Premier North American Mid-tier Gold Mining Company

2024 HIGHLIGHTS AND UPCOMING CATALYSTS



2024

- Granted BC Mines Act and Environmental Management Act permits for Cariboo Gold Project enabling to move forward with project construction and operation
 - > Bulk sample and underground ramp development successfully completed (~1.2 km) to access target area in the Lowhee Zone
 - > Bulk sample testing program ongoing
- ~US\$92 million in gross proceeds received from non-brokered (US\$34.5 million) and brokered (US\$57.5 million) private placements
 - > ~8.8% lead order from Condire Investors¹
- Secured US\$50 million credit facility with National Bank
- Completed Phase I of porphyry regional drilling at Tintic and released an updated MRE for Trixie





MINING FRIENDLY JURISDICTIONS



Brownfield properties with existing accessible infrastructure and meaningful exploration upside

CARIBOO	GOLD PROJECT AU BC, Canada 100% ownership		TINTIC PR	Utah, 100% owne
Status	 ❖ EA Certificate (granted Oct 23) ❖ Mines Act Permits (granted Nov 24) ❖ EMA* permits (granted Dec 24) Bulk Sample (Q2 25) Optimized FS (Q2 25) 		Status	 Trixie MRE (completed Mar 24) Trixie Decline (completed Sep 23) Porphyry Exploration Drilling (underway)
Reserves / Resources ¹	2.0 Moz Reserves (Au) 1.6 Moz M&I Resources (Au) 1.7 Moz Inferred Resources (Au)		Reserves / Resources ²	150 koz M&I Resources (Au) 51 koz Inferred Resources (Au)
Property Highlights	 >1,900 km² property (83 km strike) Excellent infrastructure, Indigenous partners' and BC gov't support 		Trixie Highlights	Advancing technical workExisting surface & UG infrastructure
SAN ANTO			Regional Property Highlights	 >20,500 acres of largely patented mining claims³ 23 past producing mines along 5 km corrido Prospective targetspotential high-sulphidation
Status	Stockpile processing (complete Q3 23) Advancing permitting	Canada		epithermal Au-Ag, carbonate replacement a porphyry deposits
Reserves / Resources ⁵	576 koz Indicated Resources (Au) 544 koz Inferred Resources (Au)	USA		
Property Highlights	5 known deposits with numerous gold exploration targets over 11,338 hectares			

Mexico

^{1.} Refer to the full text of the Cariboo FS technical report for the assumptions, qualifications and limitations relating to disclosure about the Feasibility Study on the Cariboo Gold Project. Mineral reserves include probable reserves 2.031 Moz Au (14.678 Mt grading 5.06 g/t Au); in Indicated, 1.564 Moz Au (14.635 Mt grading 3.32 g/t Au); in Inferred, 1.712 Moz Au (15.470 Mt grading 3.44 g/t Au). Mile resources are exclusive of mineral reserves. 2. Refer to the full text of the Surface (15.470 Mt grading 27.36 g/t Au). Mile resources (125 kt grading 11.17 g/t Au) and 51.73 g/t Au) and 51.73 g/t Au) and 61.73 g/t Au) and 61.73 g/t Au). All fine resources (125 kt grading 11.17 g/t Au) and 48.55 g/t Ag). All (1,807 acres). 4. Refer to the full text of San Antonio Gold Project and the San Antonio Technical Report for the assumptions, qualifications relating to the San Antonio Gold Project and 1.02 g/t Au), and Inferred resources 543 koz (16.5 Mt grading 1.02 g/t Au).

EXECUTING ON VISION & STRATEGY





2025E Annual Gold Production (koz)²

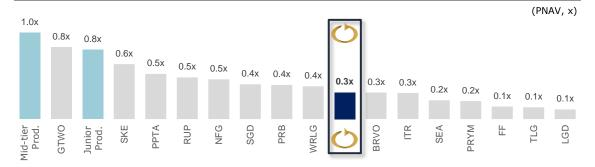
CAPITAL STRUCTURE SNAPSHOT



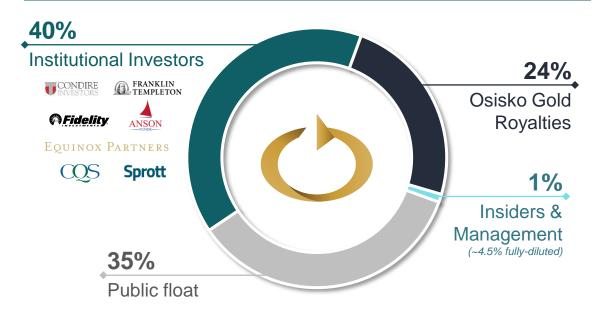
Osisko Development Corp. 1,2

Current Share Price (closing price on April 11, 2025)	C\$2.22 /share
Basic Shares Outstanding	136.6 million
Options, DSUs, and RSUs	6.0 million
Warrants ³	78.1 million
Fully Diluted Shares Outstanding	220.7 million
Market Capitalization – Basic	C\$303.3 million
Cash & Cash Equivalents	C\$106.7 million
Investment Holdings (marketable securities) ⁴	C\$25.2 million
Total Debt ⁵	C\$46.6 million
Enterprise Value - Basic	C\$218.1 million

Relative Valuation: Price / NAV



Shareholder Ownership



Analyst Coverage











Hannam&Partners





CARIBOO GOLD PROJECT

British Columbia, Canada 100% Ownership





CARIBOO GOLD PROJECT: ASSET SNAPSHOT



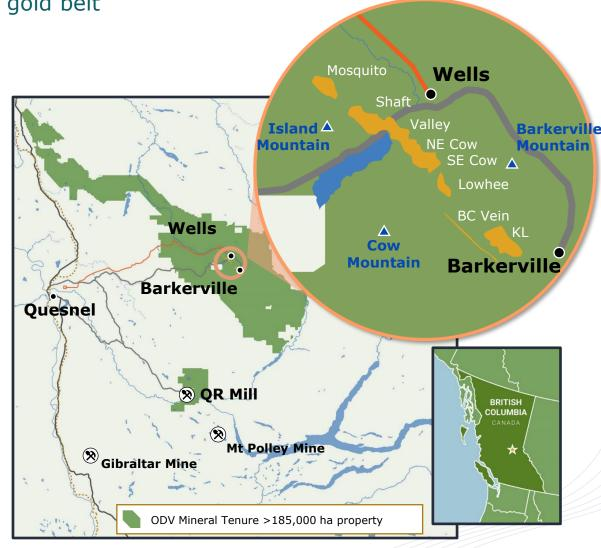
Developing a mining camp in the under-explored Cariboo gold belt

OWNERSHIP	LOCATION / LAND PACKAGE	MINE TYPE	METALS	STAGE
100% ODV	BC, Canada >185,000 ha	Underground	Gold Silver	FS (Jan-23) Permit (Nov-24)

- Two prospective mineralized trends over 83 km strike (>185,000 ha property) with 700 km drilled since 2016
- ▼ Completed FS with 12-year mine life and production up to 223 koz/yr
 - Optimized FS underway including improvements to flotation circuit & accelerated development directly to 4,900 tpd
- Brownfield site with year-round access, infrastructure and work force, and strong support from the BC government and Indigenous nations
- **Upcoming catalysts:** EA Certificate ♥; *Mines Act* permits ♥; EMA¹ permits ♥; Bulk Sample (Q2 2025); Optimized FS (Q2 2025)

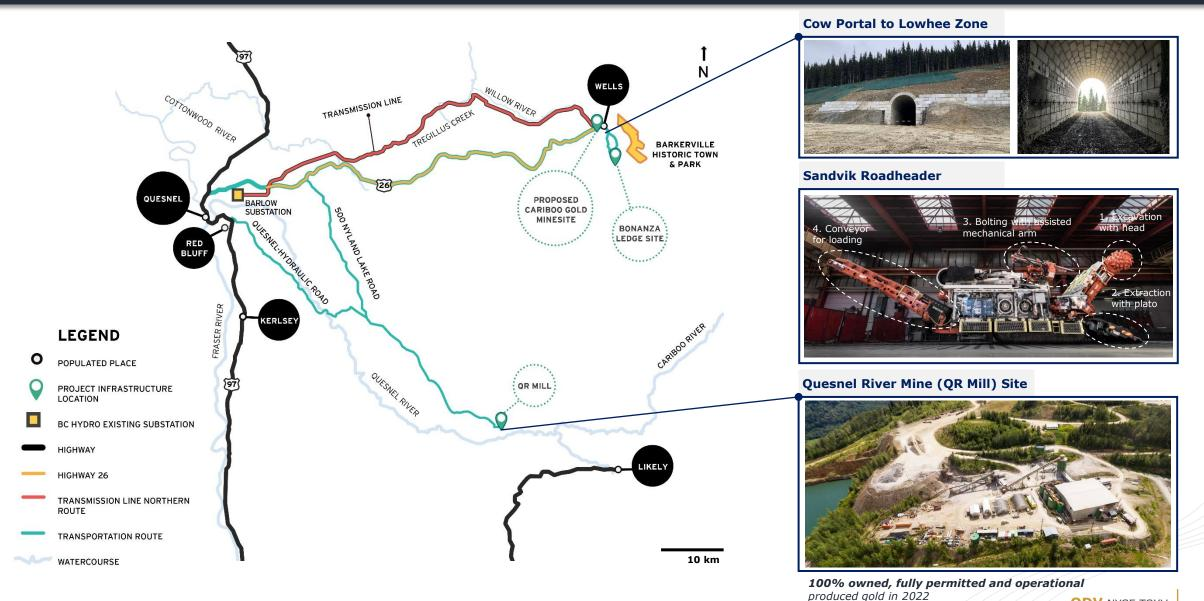
Reserves & Resources²

Classification	Tonnes (000's)	Gold Grade (g/t)	Contained Gold (000's oz)
Probable reserves	16,703	3.78	2,031
Measured resources	47	5.06	8
Indicated resources	14,635	3.32	1,564
Measured & indicated	14,682	3.33	1,571
Inferred resources	15,470	3.44	1,712



EXCELLENT INFRASTRUCTURE, ACCESSIBLE PROJECT LOCATION

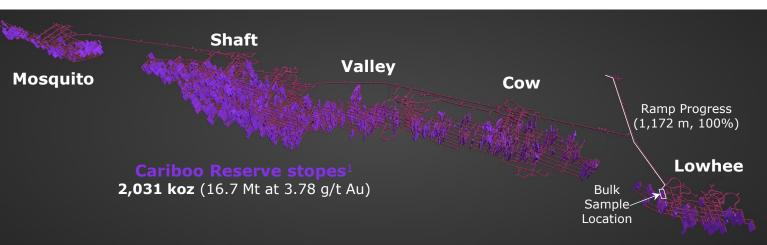





BULK SAMPLE AND UNDERGROUND DEVELOPMENT PROGRESS



Underground development 100% complete to access target area; results expected in Q2 2025







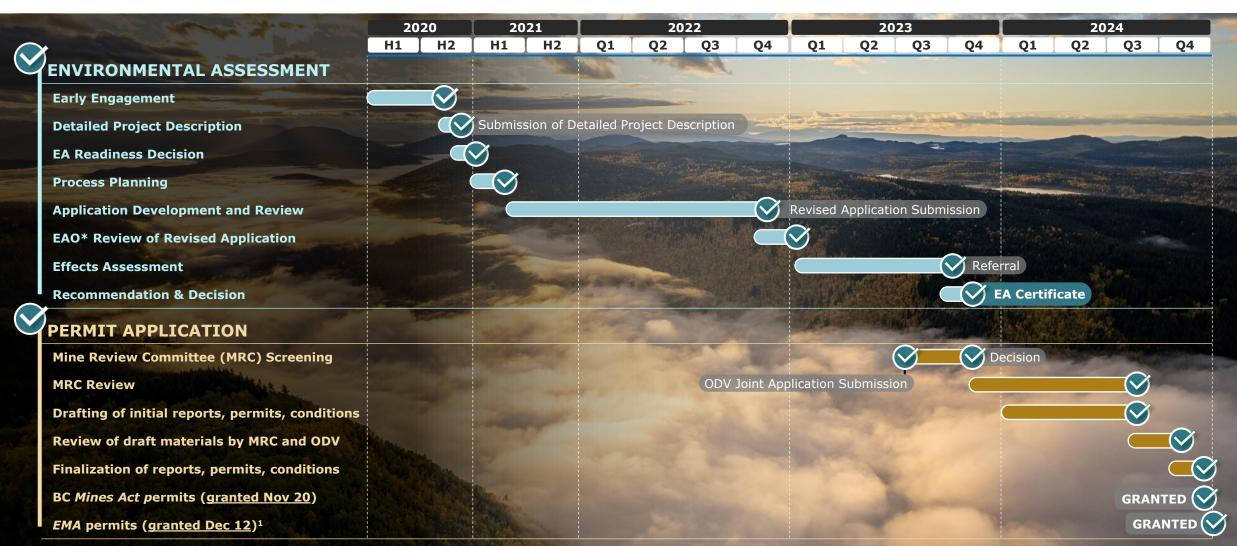


- Objective of the bulk sample is to advance underground development into the ore body and extract up to 10,000 tonnes of mineralized material for mining, ore sorting and processing testing
- > ~1,172 meters of development successfully completed (100%) to access target area²
 - Deployed a combination of continuous mining using a fullyelectric Sandvik roadheader and traditional drilling and blasting
- Anticipated completion of the program and release of results in Q2 2025

CARIBOO PROJECT PERMITTING: SUCCESSFULLY COMPLETED



BC *Mines Act* permits granted on Nov 20, 2024 — main permits for project construction & operation



^{*}Environmental Assessment Office (EAO)

^{1.} The Environmental Management Act permits pertain to any Project-related discharge activities to the environment, including water and air, and the framework and limitations thereof, within the areas outside of the immediate mine site boundaries. These primarily relate to activities during project operations.

CARIBOO FEASIBILITY STUDY AT A GLANCE¹





Mine Life

12 years

Phase I (1-3); Phase II (4-12)

First Production

2025 (Phase I)

2028 (Phase II)

Initial Capex

C\$137 M

expansion C\$451 M

Gold Recovered

1.87 Moz

(2.03 Moz Probable Reserves¹)

Gold Production²

~164,000 oz/yr

194 koz/yr (Phase II)

AISC^{2,3}

US\$968/oz

US\$886/oz (Phase II)

NPV_{5%} | IRR

Au \$1,700 C\$502 M | 20.7%

\$2,000 C\$821 M | 31.4%

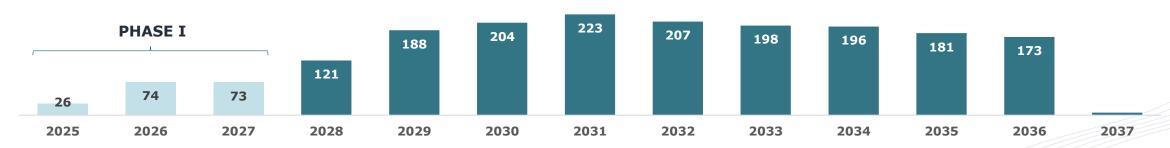
Resources¹

1.57 Moz M&I

1.71 Moz Inferred

Scalable Production Profile with Potential for Incremental Growth

(Gold production, kozpa)



CARIBOO IS AN ATTRACTIVE PROJECT IN A TIER 1 JURISDICTION





GRID POWER 6.6¢ per kWh

Equipment and fleet electrification benefitting from BC Hydro power



ACCESSIBLE PROJECT LOCATION

Connected via Highway 26 and located near major towns with access to skilled labour



>\$250M EXISTING INFRASTRUCTURE

Fully permitted and functional QR mill, equipment (roadheader, ore sorter, water treatment plant), lodging facilities



LOW IMPACT MINING

Significant reduction in carbon footprint and costs (energy, water) by use of ore sorter and roadheader technologies

~350M AVG DEPOSIT DEPTH

Remains open at depth with anomalous gold intercepted to a depth of ~900 meters

STRONG PARTNERSHIPS

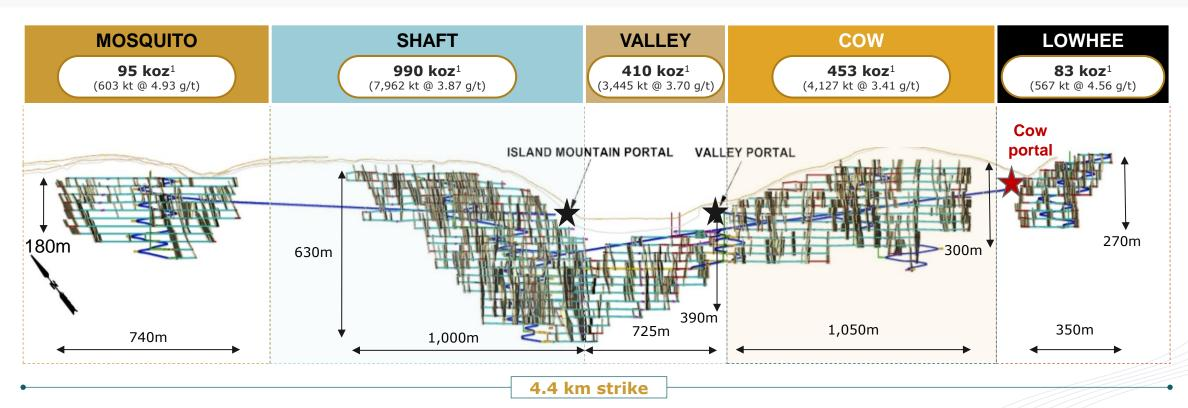
Participation agreements signed with Lhtako Dené Nation and Williams Lake First Nation

MINE DESIGN SUMMARY



Phase 1 production to come from Lowhee, Shaft and Mosquito deposits

- The vertical extent of all mineable blocks averages ~350 meters and mineralization has been tested down to 900 meters
- The mine is planned to be accessed by two portals from surface (Cow and Valley portals)
- Mineralization is open at depth and along strike and between some deposits due to lack of surface drilling
- A series of internal ramps connected to the main ramps provide access to all mining zones, as illustrated below

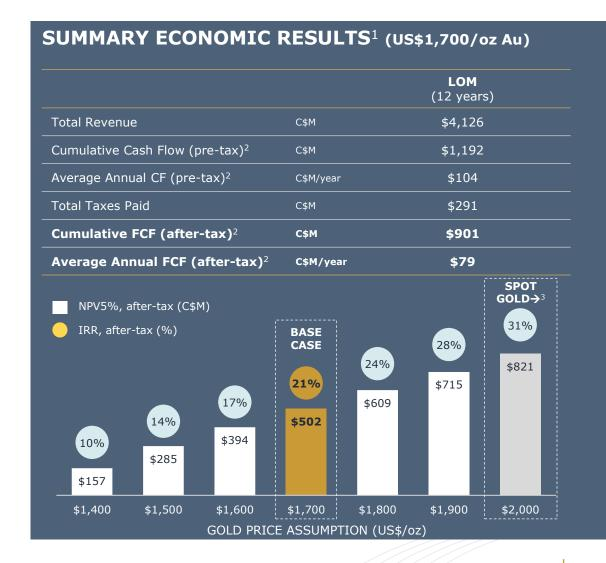


CARIBOO 2023 FEASIBILITY STUDY SUMMARY





Summary Operation	Summary Operating Metrics ¹								
		Phase 1 (2025 - 2027)	Phase 2 (2028 - 2037)	LOM (12 years)					
Ore Mined	Mt	1.5	15.2	16.7					
Throughput	tpd	1,500	4,900	4,056					
Average Grade	g/t Au	4.43	3.72	3.78					
Average Recovery	%	93.6%	91.8%	92.0%					
Gold Production	koz	205	1,663	1,869					
Avg. Gold Production	koz/yr	73	194	164					
Operating Costs	C\$/t mined	\$170	\$96	\$103					
Initial / Expansion Capex	C\$M	\$137	\$451	\$588					
Sustaining Capex	C\$M	\$134	\$332	\$467					
Total Cash Costs ²	US\$/oz	\$1,149	\$748	\$792					
AISC ²	US\$/oz	\$1,634	\$886	\$968					



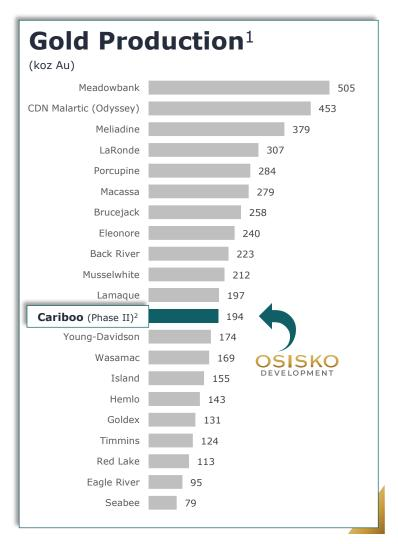
^{1.} Refer to the full text of the Cariboo FS technical report for the assumptions, qualifications and limitations relating to disclosure about the Feasibility Study on the Cariboo Gold Project.

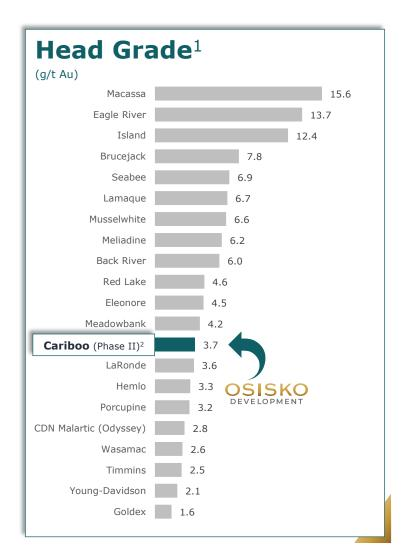
2. This is a non-IFRS measure. Refer to "Non-IFRS Financial Measures" on page 3. 3. Spot gold of \$3,238/oz as at Apr 11, 2025.

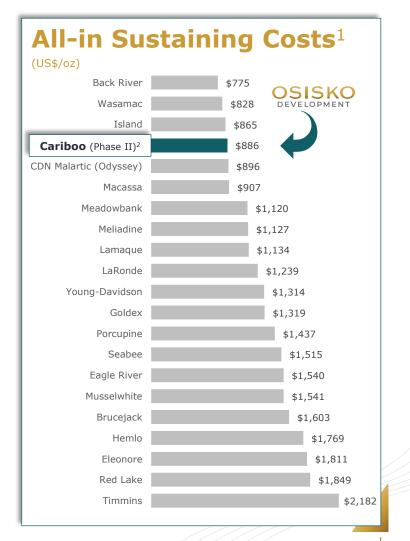
WELL POSITIONED AMONG CANADIAN UG MINES & PROJECTS



Cariboo compares favourably relative to existing underground gold operations and projects in Canada

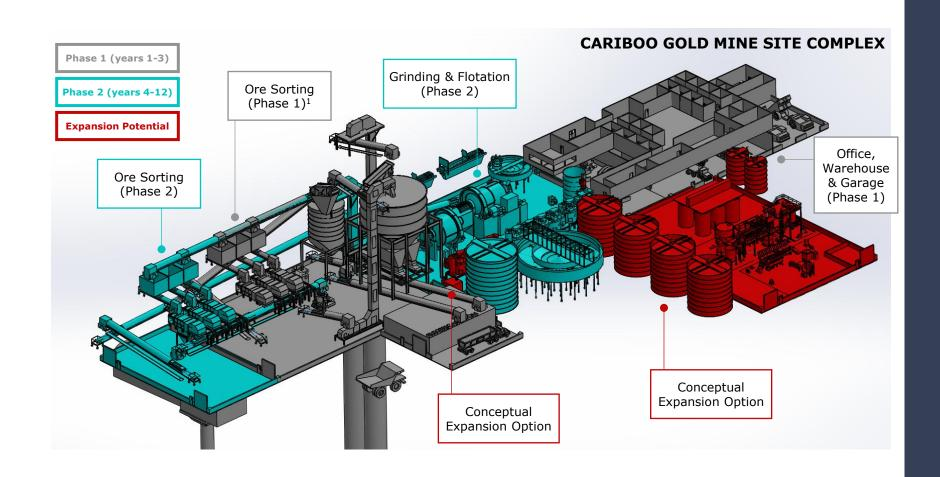






PROCESSING CAPACITY: EXPANSION POTENTIAL





STREAMLINED
DESIGN THAT
ALLOWS SCALING
PROCESSING
CAPACITY BEYOND
4,900 TPD

Current Phase II design layout incorporates sufficient room for future throughput expansion potential

NATURE OF MINERALIZATION FAVORABLE TO ORE SORTING



Metallurgical testing to date indicates that Cariboo mineralization is well suited for ore sorting

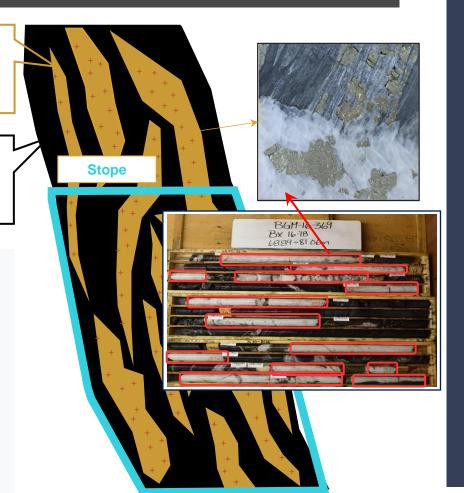
Ore Sorting Separates Gold Rich (11.0 g/t1) Host Rock from Unmineralized Sandstone

Pyrite hosted in quartz veins High Density Material (~5 g/cm³)

Sandstone

Low Density Material (~2.5 g/cm³)
Unmineralized Waste

- Stopes designed to follow vein corridors
- Gold uniquely pyrite hosted within a high-density network of mineralized quartz veins
- Ore sorting effective at separating sandstone (waste) from the high-density gold-associated pyrite
- 95.6% average gold recovery and 62.1% separation of the waste material based on testing to date²



481 VEIN CORRIDORS

2 M MINIMUM WIDTH OF VEIN CORRIDORS

6.7 KM MODELLED STRIKE LENGTH

700 M WIDTH TO A DEPTH OF 600 M AND OPEN

~11 G/T AVG
ESTIMATED UNCAPPED
LENGTH WEIGHTED GRADE OF
QUARTZ VEINS IN VEIN
CORRIDORS¹

ORE SORTER UP "GRADE" PROCESS¹



Ore sorting provides significant benefits at low opex of ~\$1-2 per tonne feed



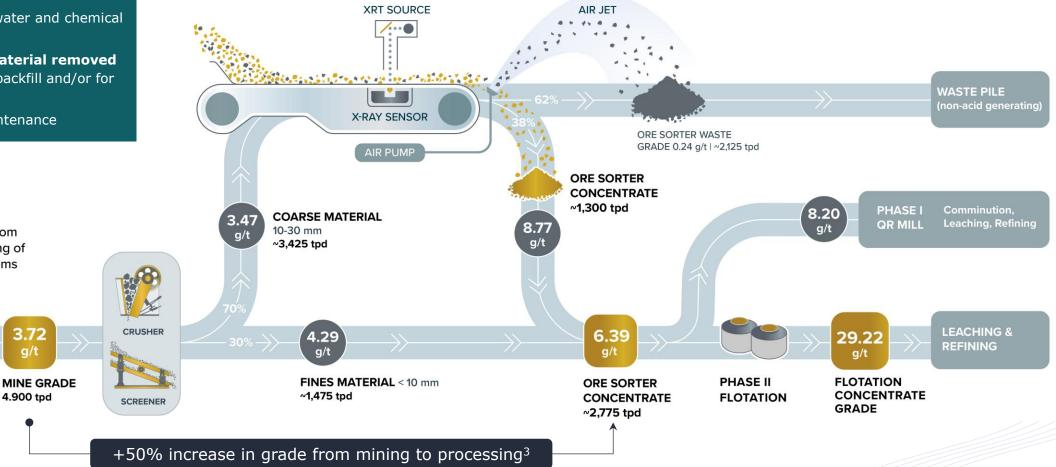
A GREEN TECHNOLOGY

- Reduced energy, water and chemical usage
- +43% of mined material removed as waste (used as backfill and/or for road construction)

Dilution from

bulk mining of vein systems

> Robust and low maintenance



Source: Cariboo FS - Phase II.

Stope

AVERAGE GOLD

VEIN GRADE²

ORE SORTER TREATMENT

ODV NYSE TSXV osiskodev.com

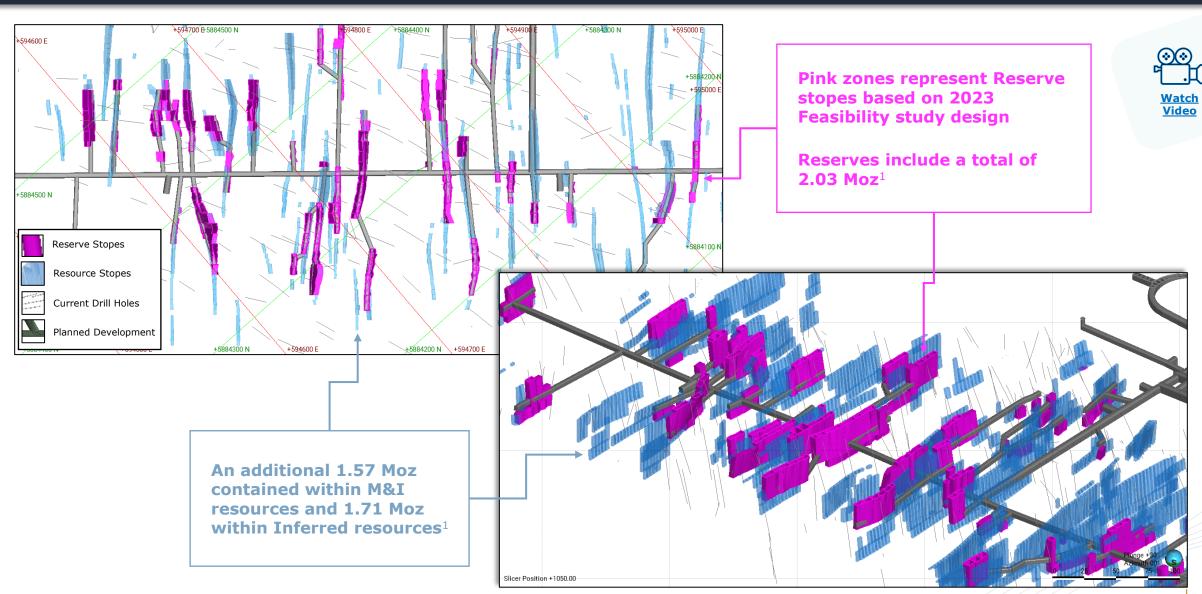
^{1.} Estimates based on LOM average estimated processed grades as defined in the Cariboo FS. Refer to the full text of the Cariboo FS technical report for the assumptions, qualifications and limitations relating to disclosure about the Feasibility Study on the Cariboo Gold Project.

2. Average estimated uncapped length weighted grade based upon work completed to date by ODV and verified by ODV QP Daniel Downton. The Cariboo FS does not include references to estimated average uncut gold vein grade.

CARIBOO RESOURCE CONVERSION POTENTIAL

Plan & Isometric View – North/Central Portion of Level 1050 Shaft Zone +/-15m



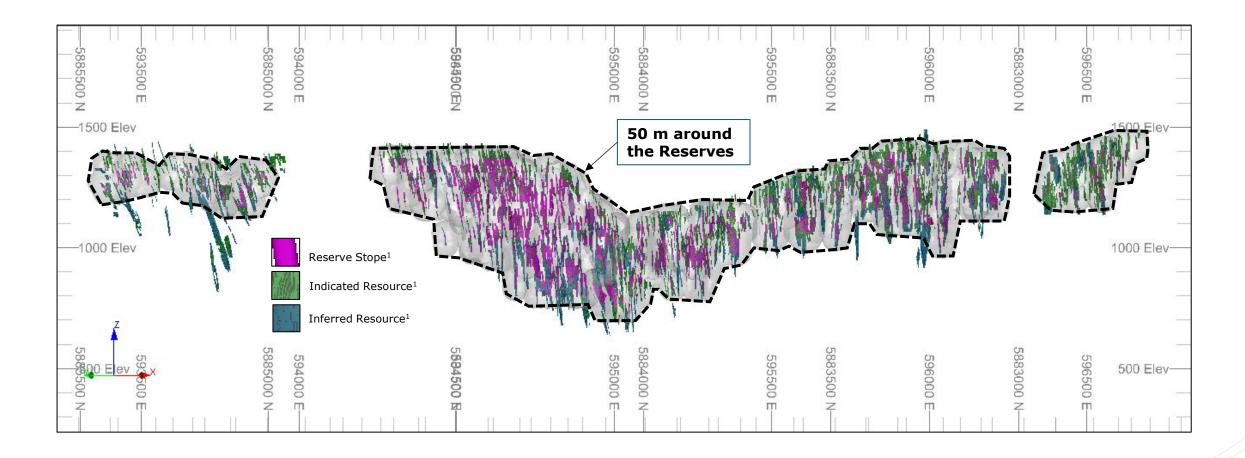


Source: Based on 2023 Cariboo FS Design.

NEAR STOPE RESOURCE CONVERSION POTENTIAL



Resource stopes are located in close proximity to reserve stopes and planned infrastructure/development

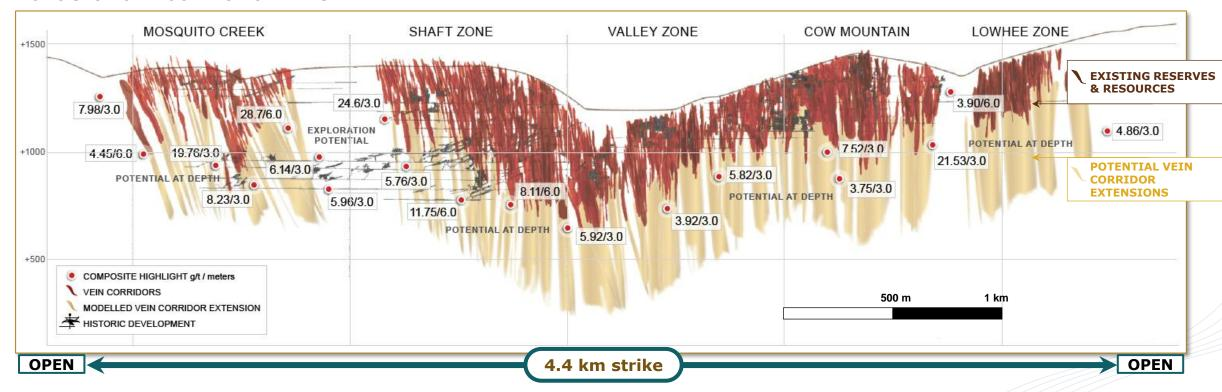


CARIBOO EXPLORATION POTENTIAL AT DEPTH



- 2.03 Moz Au at 3.8 g/t Au in Probable Reserves¹
- 1.57 Moz Au at 3.3 g/t Au M&I resources, 1.71 Moz at 3.44 g/t Au Inferred Resources with potential to be converted¹
- >500 m additional depth potential of known vein corridors adjacent to mine plan untested
- Mineralized veins intersected at depth to ~900 m and still open
- **▼** Average deposit depth is ~350 m

LONG SECTION: LOOKING NORTHEAST



A POTENTIAL GENERATIONAL DISTRICT



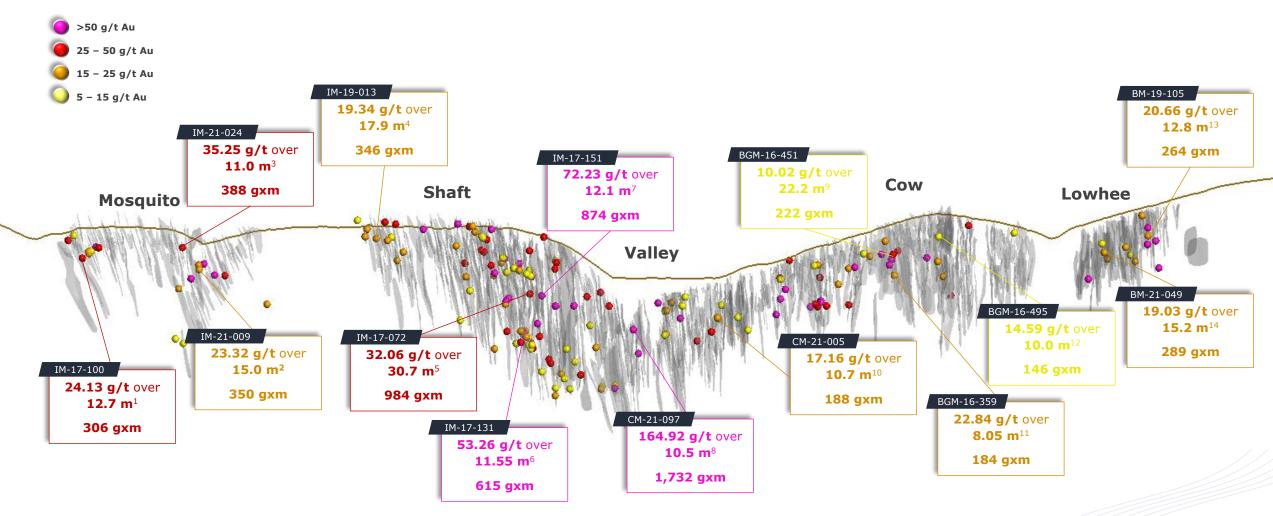
Long Section of Selected Canadian Operating Underground Mines vs. Cariboo Gold **OSISKO DEVELOPMENT AGNICO EAGLE ALAMOS GOLD AGNICO EAGLE** Cariboo Deposit1 Young-Davidson² Goldex^{3,4} LaRonde Zone 53,5 Head Grade (Au) 3.78 g/t 2.08 g/t 1.55 g/t 3.62 g/t 194 koz (Phase II) **Gold Production** 174 koz 131 koz 307 koz AISC (US\$/oz) \$886 / oz \$1,314 / oz ~\$1,319 / oz ~\$1,239 / oz 2.03 Moz Reserves 3.03 Moz 0.79 Moz 0.66 Moz Resources (M&I | Inf) 1.57 | 1.71 Moz 1.19 | 0.20 Moz 1.69 | 0.89 Moz 0.82 | 1.24 Moz 4.4 km strike 1,000 m STRONG POTENTIAL AT DEPTH 1,000 m 2,000 m

Cariboo's deposit has only been drilled to an average depth of ~350 m and remains open along strike and at depth

CARIBOO SELECT HIGH GRADE DRILL RESULTS



High-grade intercepts are consistently present throughout the entire deposit



gxm = grade (g/t) x length (m)

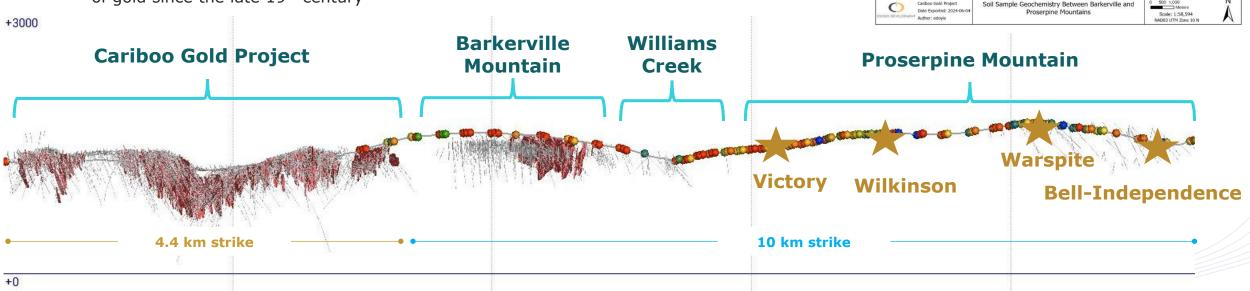
1. Refer to BGM news release dated May 25, 2017 (BGM Intersects 24.13 g/t Au Over 12.70 Metres at Mosquito Creek). 2. Refer to ODV news release dated Jun 2, 2021 (ODV Intersects 23.32 g/t Over 15.0 m on Island Mountain at Cariboo and Announces the Grant of Replacement Restricted Share Units). 3. Refer to BGM news release dated May 6, 2021 (ODV Intersects 35.25 g/t Gold Over 11.0 Metres On Island Mountain At Cariboo). 4. Refer to BGM news release dated March 26, 2019 (BGM Expands Mineralization by 175 Metres at Island Mountain). 5. Refer to BGM news release dated April 17, 2017 (BGM Intersects 19.20 g/t Au over 28.55 metres at Shaft Zone). 6. Refer to BGM news release dated April 17, 2017 (BGM Intersects 19.00 g/t Au over 28.55 metres at Shaft Zone). 7. Refer to BGM news release dated Jun 1, 2022 (DDV Intersects 16.92 g/t Gold over 10.50 metres at Cariboo Gold Project, Valley Zone). 9. Refer to BGM news release dated Jun 1, 2022 (DDV Intersects 16.92 g/t Gold over 10.50 metres at Cariboo Gold Project, Valley Zone). 9. Refer to BGM news release dated Jun 2, 2021 (DV Intersects 10.00 g/T (0.29 oz/t) Au Over 2.20 Metres including 13.01 g/t (0.310 g/t) (0.3

ADJACENT PROSPECTS: WILLIAMS CREEK TO PROSERPINE



Gold

- Directly southwest of the Cariboo Gold Project is a series of prospects delineated by soil sample geochemical anomalies
- Drilling on Proserpine Mountain in 2019 (2,675 meters in 6 holes) intersected 17.78 g/t Au over 5.60 meters including 112 g/t over 0.60 m, 26.08 g/t over 3.00 m including 84.90 g/t over 0.90 m¹
 - > An additional 2,917 m were drilled in 5 holes in 2020 intersected **7.96 g/t** over 9.0 m, including **19.15 g/t over 0.60 m**²
- > The scale of these prospects could potentially host a deposit similar to the CGP
- Historic placer mines in creeks crossing these zones have produced millions of ounces of gold since the late 19th century

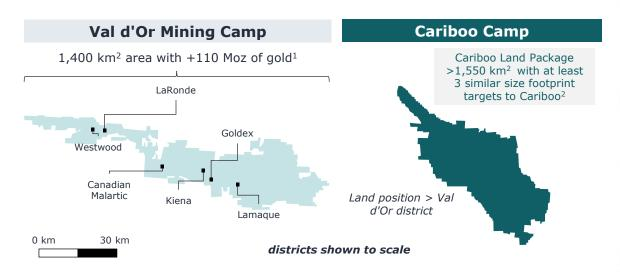


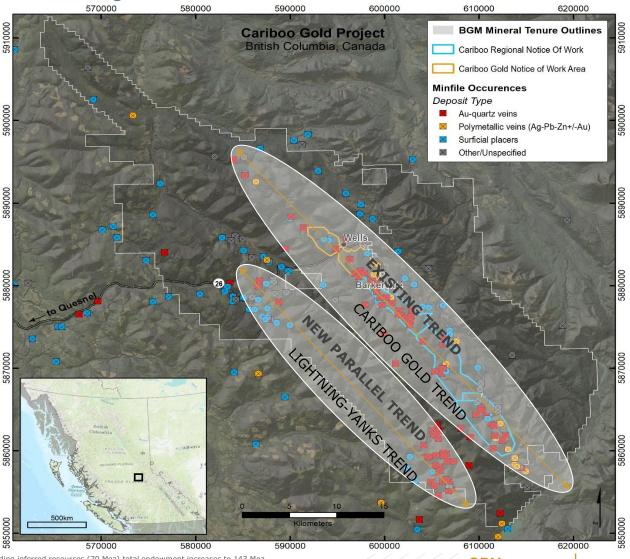
DEVELOPING A MINING CAMP



Cariboo hosts two main trends over 83 km in combined strike length

- District-scale exploration upside in under-explored Cariboo Gold Belt
- High degree of confidence in geological model with anomalous gold values >2.0 g/t Au in ~80% of drill holes
- >185,000 ha property with 83 kilometers strike of gold targets
- √ ~700,000 meters drilled since 2016
- Strong support from the BC government
- ▼ Year-round exploration and access, infrastructure and work force





^{1.} Source: DigiGeodata as at Dec 31, 2019. Total gold endowment includes historical production (73 Moz), reserves (19 Moz), and M&I resources (21 Moz). Including inferred resources (70 Moz) total endowment increases to 143 Moz. 2. Total land package of ~1,900 km² over all claims, including those around QR mill.

ODV NYSE TSXV osiskodev.com



TINTIC PROJECT

Utah, USA 100% Ownership





TINTIC PROJECT: ASSET SNAPSHOT

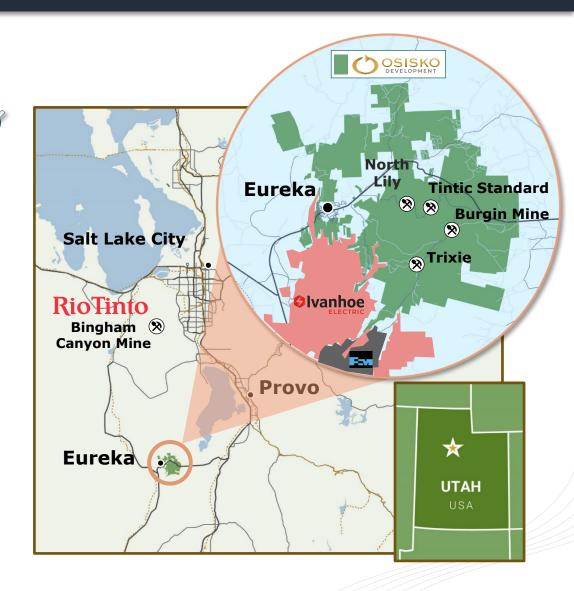


Highly Productive Historical Mining District

OWNERSHIP	LOCATION / LAND PACKAGE	MINE TYPE	METALS	STAGE
100% ODV	Utah, USA >20,500 acres of largely patented claims ¹	Underground	Gold, Silver Cu, Pb, Zn	Trixie MRE (Q1 2024)

- Located 95 km south of Salt Lake City, Utah, ~65 km from the prolific Bingham Canyon copper mine, one of the largest operating open pit mines globally
- Fast-tracking Trixie while advancing other prospective exploration targets, including high quality porphyry, epithermal and CRD targets
- Second largest metal producing district in Utah following Bingham, with 23 past-producing mines located within Tintic property
- **Upcoming catalysts:** 2024 Trixie MRE (Q1 2024) **②**; Decline to Trixie main level (complete) **③**; Surface porphyry drilling²; Advancing technical work

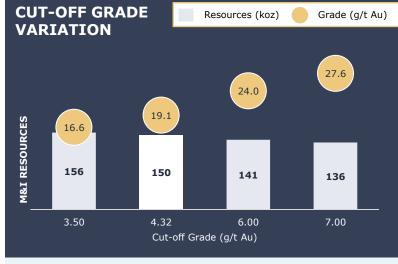




TRIXIE INITIAL MINERAL RESOURCE ESTIMATE ("MRE")1



RESOURCE	TONNES	METAL	GRADE	CONTAINED METAL		
CATEGORY	(000's)	(g/t Au)	(g/t Ag)	(000's oz Au)	(000's oz Ag)	
MEASURED	120	27.36	61.73	105	238	
INDICATED	125	11.17	59.89	45	240	
MEASURED & INDICATED	245	19.11	60.80	150	478	
INFERRED	202	7.80	48.55	51	315	



Deposit reasonably stable to COG variation

HIGH-GRADE DEPOSIT

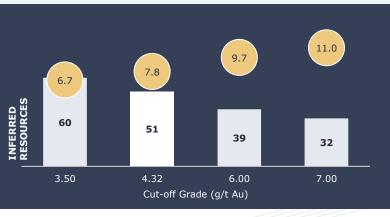
MRE comprises small footprint (440 m length x 60 m width x 195 m depth)¹

MEANINGFUL UPSIDE

~10% of the main Trixie area explored to date

+57% MEASURED RESOURCES

Contained gold ounces in measured resources increased to 105 koz vs. 2023 Trixie MRE



TRIXIE UG RAMP DEVELOPMENT: 100% COMPLETE



RAMP DEVELOPMENT: ~1,390 M (4,550 ft.)

- **▼** Complete as of September 2023
- Enables bulk extraction at higher tonnage by providing underground access to a modern, mechanized fleet
- Accelerates potential development and exploration activities at lower levels
- Decline size 16x16 ft. (5x5 m), with muckbays excavated every 300 ft. (100 m) potential to use for UG exploration platforms

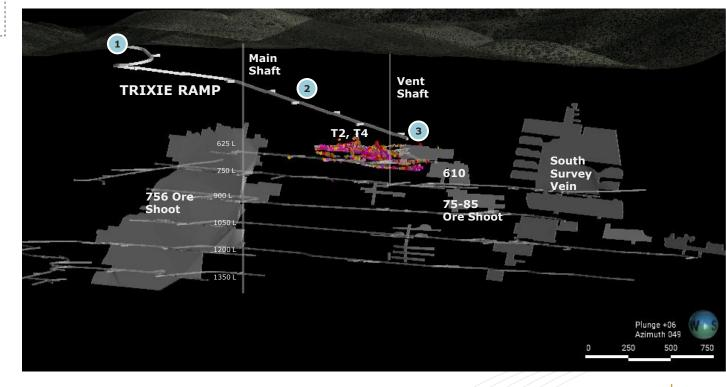






3 Historic Mineralized Zones Open at Depth and Strike

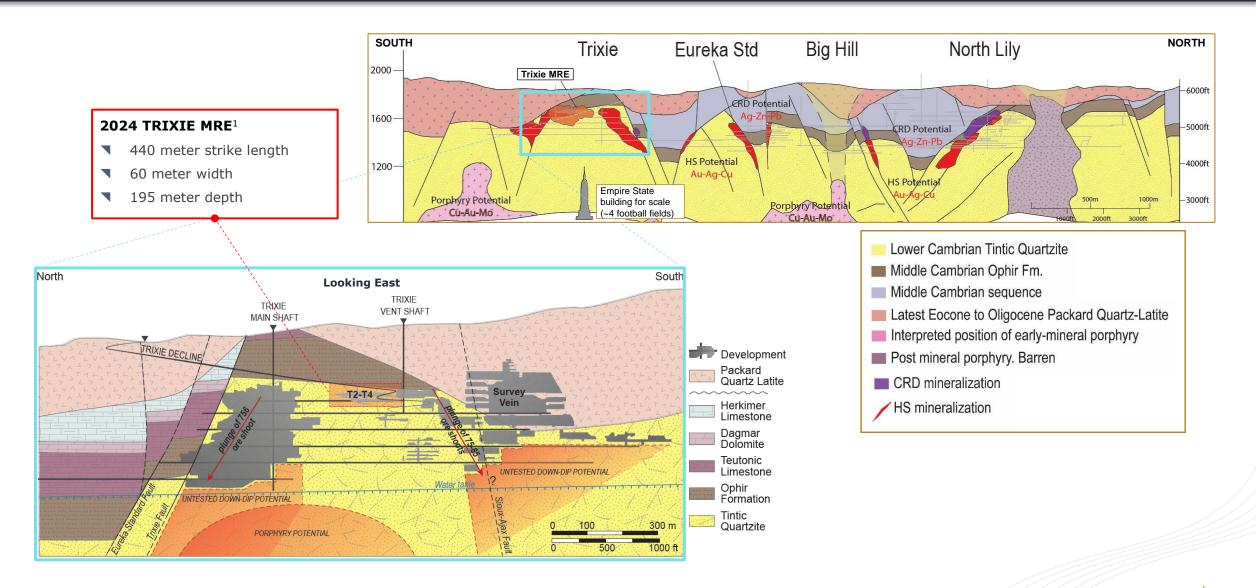
	756 ORE SHOOT	610 ORE SHOOT	SOUTH SURVEY VEIN
•	Developed over 900 ft. (275 m) strike and 1,000 ft. (300	▼ Focus of 2001-2002 mining activity	■ Mined by Kennecott in the 1980's
•	m) vertical Mined for flux by Kennecott	Mined down to the 1,200 ft. level	Extends for 3,400 ft. (1,030 m) south of the main shaft
•	Average grades 6 to 8 g/t Au ¹	■ Average grades 21 g/t Au¹	



TRIXIE EXPLORATION POTENTIAL







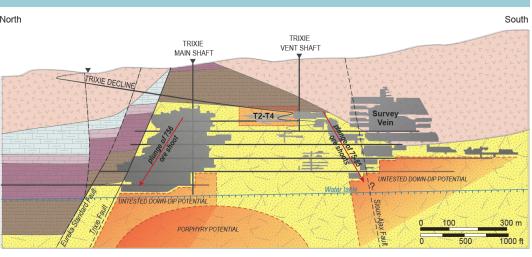
DRILLING AND CHIP SAMPLING HIGHLIGHTS



Completed a total of 6,028 m (19,776 ft) of Trixie exploration and delineation drilling in 2023

- In 2023, the Company completed a total of 6,028 m (19,776 ft) of underground drilling in 73 diamond drill holes at Trixie. Assays were finalized up to hole TRXU-DD-23-069 and were included in the 2024 Trixie MRE
- The new drilling, mapping and historical data compilation improved the interpretation and revealed significant potential for parallel high-grade gold fissure zones similar to T2 adjacent to existing mine development
- Much of the Trixie area remains unexplored

Trixie Underground Long Section



Select Chip Sampling							
HOLE ID	WIDTH	GRADE	(g/t)				
(CH)	(m)	SILVER	GOLD				
11871	0.73	209.8	1,017.0				
11801	0.55	-	4,186.5				
1163 ¹	0.61	6,699.0	5,197.8				
11141	1.52	1,224.9	1,553.1				
including	0.82	2,263.4	2,873.1				
1110 ¹	2.07	316.0	2,800.1				
including	1.22	528.9	4,757.4				
11051	0.40	102.4	1,769.3				
11021	0.37	1,560.0	2,202.9				
10111	0.55	911.1	2,352.2				
10071	1.01	2,546.1	1,381.6				
1351 ²	2.29	1,146.5	2,311.2				
1256 ²	0.91	78.7	3,901.3				
1326 ²	0.82	1,587.6	3,419.9				

Select Drilling								
HOLE ID	WIDTH	GRADI	(g/t)					
HOLE ID	(m)	SILVER	GOLD					
TUG-625-029 ²	3.81	21.48	25.95					
Including	1.52	41.80	43.00					
TUG-625-060 ²	5.33	439.26	12.58					
TUG-625-065 ²	1.22	511.00	264.00					
TUG-625-069 ²	1.22	84.30	65.50					
Including	0.30	246.00	231.00					
TUG-625-087 ³	6.25	404.19	28.72					
TUG-625-086 ³	4.57	96.98	27.26					
TUG-625-037 ⁴	2.44	90.24	53.27					
TUG-625-036 ⁴	3.35	30.89	36.81					
TRXU-DD-23-003 ⁵	6.86	231.46	62.82					
TRXU-DD-23-072A ⁶	8.99	167.64	66.04					
Including	0.46	1,523.00	610.00					
TRXU-DD-23-068 ⁶	9.45	151.04	23.89					

EAST TINTIC REGIONAL EXPLORATION POTENTIAL







High-Sulphidation Epithermal Au-Ag

Epithermal vein / breccia systems hosted primarily within the basal Tintic Quartzite host rock, found at the Trixie, Eureka Standard and the deeper levels of North Lily mines



Carbonate Replacement ("CRD") Ag-Pb-Zn

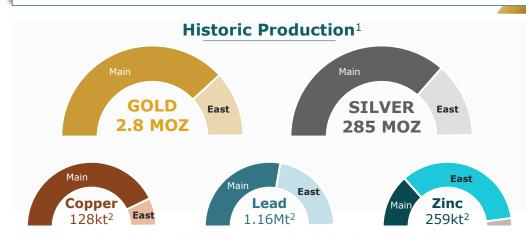
Replacement of reactive limestone more distal from causative porphyry centers on the margins of district

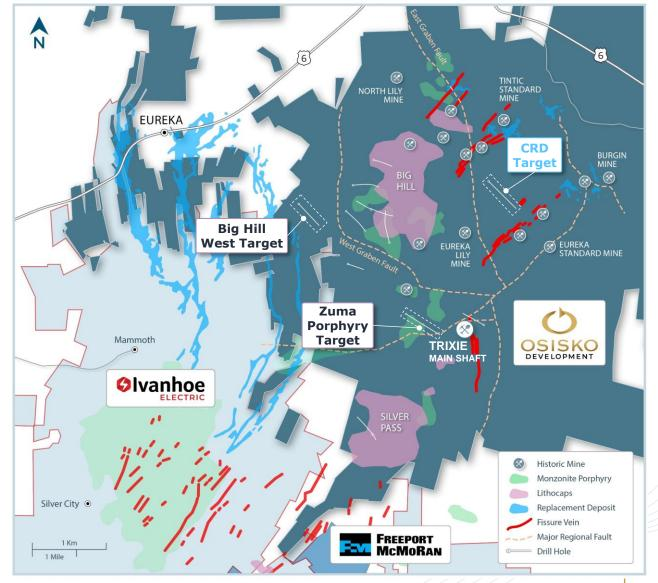
Accounts for most historical production within Tintic, including Burgin, Tintic Standard, and North Lily mines

PORPHYRY Cu-Au-Mo POTENTIAL



Advanced argillic alteration in a NNE trend of remnant **lithocaps** potentially marks a lineament of porphyry centers at depth. Historic drill testing intersected low grade porphyry mineralization





REGIONAL TARGETS: EPITHERMAL AU-AG



Targets identified based on 3D geological modelling completed to date

Eureka Standard

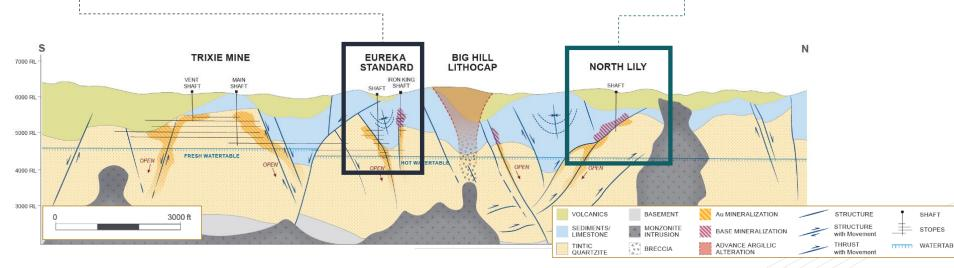
- Epithermal Au-Ag along trend NNE of Trixie
- Mineralization hosted in the brittle Tintic Quartzite with structural control along the East Tintic thrust fault and pebble dikes
- The main high-grade mineralized shoot plunges into the water table at 1,400 ft. (426 m) and remains open at depth
- Approx. historic production 360,000 tons 24 g/t Au and 319 g/t Ag¹
- STATUS: Geologic model complete and drilling is proposed; Potential to rehab workings from Trixie to Eureka Standard

North Lily

- North Lily operated between 1927 and 1940s
- All of North Lily produced 375,000 tons, at an average grade of 0.4 oz/t Au (13.728 g/t) and 9.23 oz/t Ag (316.621 g/t) (Kildale (1957))
 - Endline Dike fissure was 1.326 oz/t (45.47 g/t) gold, 4.75 oz/t (155.56 g/t) silver, and 1.37% copper¹
- Zones of characteristic high-sulfidation mineral associations NE trending dyke swarm emanating from Big Hill lithocap / porphyry
- STATUS: Data compilation and drillholes proposed along NE strike of Endline and structures parallel to Endline

Eureka Standard Ore Pile Hand Sample





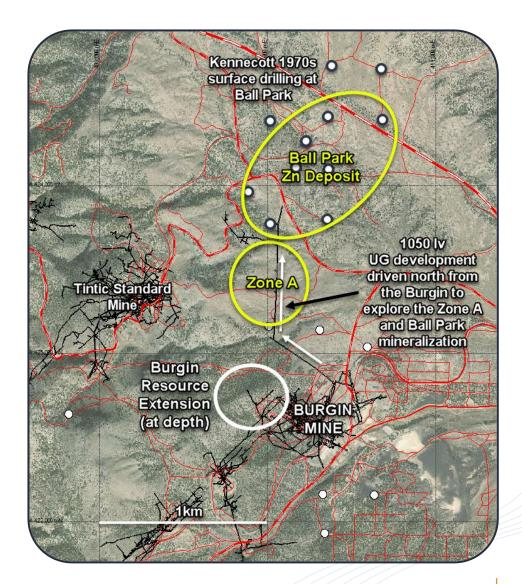
REGIONAL TARGETS: CARBONATE REPLACEMENT AG-PB-ZN



Historic Burgin Mine

- Mined by Kennecott until 1978, with the "Burgin Extension" discovered from drilling undertaken in 1980
- ▼ The Burgin mine hosts a significant Pb-Zn-Ag-Au replacement style deposit
- Ball Park target (Zn-Pb) is located 5000 ft. (1.5 km) north of the Burgin mine (Kennecott surface drilling in 1970s intersected significant Zn-Pb mineralization at Ball Park)
 - During the 1970's Kennecott developed the 1050 level north of Burgin to explore this area, with underground drilling intersecting significant base and precious metals mineralization associated with the Tintic Thrust, in a similar structural setting to the Burgin deposit
- **▼** STATUS: Early stages of data compilation, core relogging. Significant potential exists for addition CRD mineralization throughout the property

	Historic Burgin Extension Resource – 2011 NI 43-101 PEA ¹									
Class	Cut-off (oz AgEq/t)	Tons (000's)	oz Ag/t	koz Ag	oz Au/t	koz Au	% Pb	klbs Pb	% Zn	klbs Zn
Indicated	3.81	920	7.28	6,694	0.025	23	9.27	170,461	3.45	63,497
Inferred	1.52	1,357	8.71	11,823	0.013	17	14.43	391,589	5.19	140,846



REGIONAL TARGETS: PORPHYRY CU-AU-MO POTENTIAL



Big Hill Porphyry Target

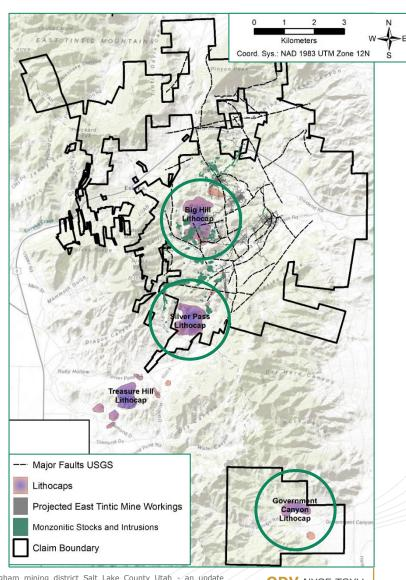
- Located 65 km south of Bingham Canyon Mine operated by Rio Tinto since 1906
 - To date produced over ~25 MT copper, ~1.5 MT molly, ~43 Moz gold, and ~425 Moz silver¹
- Indicator clay assemblages and elevated Mo and/or Cu geochem anomalies at Big Hill, Silver Pass and Government Canyon
- Limited drilling from previous operators (8 holes) intersected low grade porphyry mineralization; Multiple lithocaps mapped in the area
- Abundant stocks and intrusions throughout the district overlap the timing of mineralization
- Geochemical data indicating favorable alteration and metal assemblages
- Evidence for pre- and post-mineral normal faulting which could reduce local depth from surface to the porphyry level
- **▼** STATUS: High-potential porphyry targets identified for drilling.

Biotite rim retrograde to skarnified wall rock clast in intrusion breccia





B-type quartz veinlet with molybdenite along margins cutting intermineral monzonite porphyry, Big Hill





SAN ANTONIO PROJECT

Sonora, Mexico 100% Ownership



SAN ANTONIO PROJECT: ASSET SNAPSHOT





Asset Highlights

- **Located 160 km from airport and towns of Hermosillo and Obregon in mining-friendly Sonora**
- Constructed a heap leach pad and a carbon in column plant at the end of 2021 to process stockpiled mineralized material
 - 1.1 Mt stockpile grading 0.58 g/t Au placed on the leach pad
 - 13,591 ounces sold as at Sep 30, 2023 (complete)
- Gold mineralization identified over 10 km strike
- Mine infrastructure and water on site
- Awaiting next steps from the Mexican government on permitting
- **Under strategic review,** including potential for a financial or strategic partner in the asset or for a full or partial sale of the asset

Mineral Resources¹

MATERIAL	INDICATED			INFERRED		
MATERIAL	Tonnes	Grade	Contained	Tonnes	Grade	Contained
	(Mt)	(g/t Au)	(koz Au)	(Mt)	(g/t Au)	(koz Au)
Oxide	2.7	0.89	77	4.6	0.74	111
Transitional	1.8	1.02	59	2.1	0.9	61
Sulfide	10.4	1.31	441	9.8	1.18	371
TOTAL	14.9	1.20	577	16.5	1.02	543



APPENDIX

WORLD-CLASS LEADERSHIP



SEAN ROOSEN, CHAIR & CEO

- Founding member of Osisko Mining Corporation (2003-2014)
- Responsible for developing the strategic plan for the discovery, financing and development of the Canadian Malartic Mine
- Led the efforts for the maximization of shareholders' value in the sale of Osisko Mining Corporation, that resulted in the creation of Osisko Gold Royalties
- Former Chairman of Osisko Mining Corp. partner in the development of Windfall

CHRIS LODDER, PRESIDENT

- 30 years' experience working on and managing Greenfields exploration, Brownfields exploration, and mine development
- Led teams responsible for discoveries of 34+ Moz of gold
- President and CEO of Barkerville Gold Mines until its acquisition by Osisko Gold Royalties in 2019

ALEXANDER DANN, CFO, CPA, CA

- 25 years of experience leading finance operations and strategic planning for companies in the mining and manufacturing sectors
- He obtained his Chartered Accountant designation in 1995, and holds a Bachelor degree in Business Administration from L'Universite Laval in Quebec

DAVID ROULEAU, VICE PRESIDENT, PROJECT DEVELOPMENT

- Seasoned executive with +35 years of operational and management experience in the mining industry across projects and operations.
 Served as VP Mine Optimization and Strategic Planning at Victoria Gold overseeing the Brewery Creek Project and other strategic initiatives
- VP of Operations for Barkerville Gold Mines (2016-2018); Taseko Mines (2010-2016); and spent 17 years with Teck Cominco
- Holds a BSc in Mine Engineering (South Dakota School of Mines) and a Mine Technology Diploma (Haileybury School of Mines)

LAURENCE FARMER, GENERAL COUNSEL & VP STRATEGIC DEVELOPMENT

- Over 10 years of experience in investment banking & corporate law with RBC Capital Markets and Norton Rose Fulbright LLP
- Previously Senior Counsel of Osisko Gold Royalties

PHILIP RABENOK, VICE PRESIDENT, INVESTOR RELATIONS, CFA

- Over 10 years of transactional, capital markets, and corporate experience in the resources sector, most recently in an Investor Relations role at IAMGOLD Corp.
- Previously worked in mining investment banking and equity research at Société Générale and Scotiabank

BOARD OF DIRECTORS

- Sean Roosen (Executive Chair)
- Charles Page
- Michèle McCarthy
- Duncan Middlemiss
- David Danziger
- Stephen Quin

BEST IN CLASS ESG



Committed to responsible mining practices, strong relationships, and mutual support with all partners

DEVELOPMEN

ENVIRONMENT

- Osisko Development constructed two water treatment plants to treat contact water and effluent
- Reclamation underway for the Mosquito Creek legacy tailings disposal
- Collaboration agreement sign with BC Government for the reclamation of the Jack of Club lake tailings disposal area
- Open and transparent dialogue with the Ministry of Energy, Mines and Low Carbon Innovation, and Ministry of Environment and Climate Change Strategy

INDIGENOUS NATIONS



- Participation agreement sign with the Williams Lake First Nation in July 2022
- The Company is working towards an agreement with the Xatśūll First Nation, with whom it continues to engage and consult

PERMITTING

- Positive permitting climate in central BC given dearth of well-paying jobs from logging industry slowdown
- Completed the Application Review process in January 2022
- Environmental Assessment Certificate granted in October 2023
- Mines Act permits granted in November 2024, Environmental Management Act permits granted in December 2024

COMMUNITY



- Actively involved in the Wells community
- Provided funding to local organizations in support of various initiatives, including: Wells Community Foundation; Island Mountain Arts; Wells and Area Community Association and others
- Involved in the various activities in the Barkerville Historic Town (initiated the collection of funds in support of the development of an underground mining exhibit)

CARIBOO MINERAL RESERVES & RESOURCES

(Measured and Indicated Resources are exclusive of Reserves)



MINERAL RESOURCES	MEASURED		INDICATED		MEASURED & INDICATED		INFERRED					
Deposit	Tonnes (000's)	Grade (g/t)	Ounces (000's)	Tonnes (000's)	Grade (g/t)	Ounces (000's)	Tonnes (000's)	Grade (g/t)	Ounces (000's)	Tonnes (000's)	Grade (g/t)	Ounces (000's)
Bonanza Ledge	47	5.06	8	32	4.02	4	79	4.64	12	-	-	-
BC Vein	_	-	_	1,030	3.12	103	1,030	3.12	103	461	3.55	53
KL	-	-	_	386	3.18	39	386	3.18	39	1,918	2.75	169
Lowhee	_	-	_	1,368	3.18	140	1,368	3.18	140	445	3.34	48
Mosquito	-	-	-	1,288	3.68	152	1,288	3.68	152	1,290	3.55	147
Shaft	_	-	-	4,781	3.39	523	4,781	3.39	523	6,468	3.84	800
Valley	-	-	-	2,104	3.14	213	2,104	3.14	213	2,119	3.30	225
Cow	-	-	-	3,644	3.31	388	3,644	3.31	388	2,769	3.03	270
TOTAL RESOURCES	47	5.06	8	14,635	3.32	1,564	14,682	3.33	1,571	15,470	3.44	1,712

MINERAL RESERVES	PROBABLE RESERVES					
Deposit	Tonnes (000's)	Grade (g/t)	Ounces (000's)			
Cow	4,127	3.41	453			
Valley	3,445	3.70	410			
Shaft	7,962	3.87	990			
Mosquito	603	4.93	95			
Lowhee	567	4.56	83			
TOTAL RESERVES	16,703	3.78	2,031			

MINERAL RESERVES

- Totals may not add up due to roundin
- Mineral Reserves have been estimated in accordance with CIM Definition Standards for Mineral Resources and Mineral Reserves (2014), which are incorporated by reference in NI 43-101.
- Mineral Reserves used the following assumptions: US\$1,700/oz gold price, USD:CAD exchange rate of 1.27, and variable cut-off value from 1.70 g/t to 4.00 g/t Au.
- 4. Mineral Reserves include both internal and external dilution along with mining recovery. The external dilution is estimated to be 8%. The average mining recovery factor was set at 93.6% to account for ore left in each block in the margins of the deposit.

MINERAL RESOURCE

- 1. Mineral Resources are exclusive of Mineral Reserves. Mineral Resources that are not Mineral Reserves do not have demonstrated economic viability.
- The Mineral Resource Estimate conforms to the 2014 CIM Definition Standards on Mineral Resources and Reserves and follows the 2019 CIM Estimation of Mineral Resources and Mineral Reserves Best Practice Guidelines.
- 3. A total of 481 vein zones were modelled for the Cow Mountain (Cow and Valley), Island Mountain (Shaft and Mosquito), Barkerville Mountain (BC Vein, KL, and Lowhee) deposits and one gold zone for Bonanza Ledge. A minimum true thickness of 2.0 m was applied, using the Au gold grade of the adjacent material when assayed or a value of zero when not assayed.

 The estimate is reported for a potential underground scenario at a cut-off grade of 2.0 g/t Au, except for Bonanza Ledge at a cut-off grade of 3.5 g/t Au. The cut-off grade for the Cow, Valley, Shaft Mosquito, BC Vein, KL, and Lowhee deposits was calculated using a gold price of 1.551 700/oz 1150:CAD exchange rate of 1.27 global mining cost of \$54.37/t
- Valley, Shaft, Mosquito, BC Vein, KL, and Lowhee deposits was calculated using a gold price of U\$\$1,700/oz; U\$5):CAD exchange rate of 1.27; global mining cost of \$54.32/t; processing and transport cost of \$22.29/t; G8A plus Environmental cost of \$15.31/t; and sustaining CapEx cost of \$31.19/t. The cut-off grade for the Bonanza Ledge deposit was calculated using a gold price of U\$\$1,700/oz; U\$5):CAD exchange rate of 1.27; global mining cost of \$79.13/t; processing and transport cost of \$65.00/t; and G8A plus Environmental cost of \$51.65/t. The cut-off grades should be re-evaluated in light of future prevailing market conditions (metal prices, exchange rate, mining cost, etc.).

 Bulk density varies from 2.69 a/cm³ to 3.20 a/cm³.
- A four-step capping procedure was applied to composited data. Restricted search ellipsoids ranged from 7 to 50 g/t Au at four different distances ranging from 25 m to 250 m. High-grades at Bonanza Ledge were capped at 70 g/t Au on 2.0 m composited data.
- 7. The gold Mineral Resources for the Cow, Valley, Shaft, Mosquito, BC Vein, KL, and Lowhee vein zones were estimated using Datamine Studio™ RM 1.9 software using hard boundaries on composited assays. The silver Mineral Resources and the dilution halo gold mineralization were estimated using Datamine Studio™ RM Pro 1.11. The OK method was used. Mineral Resources for Bonanza Ledge were estimated using GEOVIA GEMSTM 6.7 software using hard boundaries on composited assays. The OK method was used to interpolate a block model.
- 8. Results are presented in situ. Calculations used metric units (metres, tonnes, g/t). Any discrepancies in the totals are due to rounding effects.

SAN ANTONIO MINERAL RESOURCES



DEPOSIT	CATECORY	TONNES	GRADE	: (g/t)	CONTAINED METAL		
DEPOSIT	CATEGORY	(Mt)	SILVER	GOLD	SILVER (Moz)	GOLD (koz)	
CALIFORNIA	Indicated	3.9	2.5	1.22	0.31	153	
	Inferred	1.6	3.3	1.10	0.17	58	
GOLFO DE ORO	Indicated	5.7	2.5	1.44	0.46	262	
	Inferred	6.4	2.5	1.24	0.52	254	
HIGH LIFE	Indicated	-	-	-	-	-	
	Inferred	0.8	4.9	0.83	0.13	22	
SAPUCHI	Indicated	5.4	3.5	0.93	0.61	162	
	Inferred	7.6	3.8	0.85	0.94	208	
CALVARIO	Indicated	_	_	-	_	-	
	Inferred	0.1	0.0	0.53	-	2	
TOTAL	Indicated	14.9	2.9	1.20	1.37	576	
	Inferred	16.6	3.3	1.02	1.76	544	

2024 TRIXIE MINERAL RESOURCES ESTIMATE



DOMAIN	CATEGORY	TONNES	GRADE (AU G/T)	CONTAINED GOLD (OZ)	GRADE (AG G/T)	CONTAINED SILVER (OZ)
Т2	Measured	22,678	106.27	77,484	115.99	84,572
	Indicated	11,939	23.19	8,902	51.07	19,602
	M+I	34,617	77.62	86,387	93.60	104,173
	Inferred	1,996	9.82	630	61.38	3,938
	Measured	2,385	9.46	725	75.34	5,776
Т3	Indicated	970	5.47	171	57.32	1,787
	M+I	3,355	8.30	896	70.13	7,564
	Inferred	139	6.27	28	63.14	282
	Measured	94,784	8.93	27,227	48.41	147,520
T4 + Wild Cat + 40 FLT	Indicated	51,827	6.48	10,795	37.59	62,637
	M+I	146,611	8.07	38,023	44.58	210,156
	Inferred	104,676	6.57	22,127	38.57	129,792
75-85	Measured	-	-	-	-	_
	Indicated	60,008	12.93	24,943	80.95	156,185
	M+I	60,008	12.93	24,943	80.95	156,185
	Inferred	94,793	9.12	27,784	59.28	180,666
TOTAL	Measured	119,847	27.36	105,437	61.73	237,868
	Indicated	124,743	11.17	44,811	59.89	240,211
	M+I	244,590	19.11	150,248	60.80	478,078
	Inferred	201,603	7.80	50,569	48.55	314,678
				101001		

NOTES

US\$23/oz and metallurgical silver recovery of 45%.

US\$2502 and intelliging can silver recovery 01-576.
The 2024 Trixie MRE is comprised of six zones within the greater Trixie area: T2, T3, T4, Wild Cat, 40 Fault and 75-85.

Average bulk density values in the mineralized domains were assigned to the T2 (2.955 T/m3), T3 (2.638 T/m3), T4(2.618 T/m3), Wild Cat, and 40 Fault (2.621 T/m3), and 75-85 (2.617 T/m3) domains.

Any discrepancies in the totals are due to rounding effects. Neither the Company nor Micro International Limited is aware of any known environmental, permitting, legal, title-related, taxation, socio-political, marketing or other relevant issue that could materially affect the mineral resource estimate other than disclosed in this news release.

Technical information differs from similar information made public by U.S. companies subject to the reporting and disclosure requirements of the U.S. Securities

and Exchange Commission, Refer to "Cautionary Statement to U.S. Investors".

Effective date of the 2024 Trixie MRE is March 14, 2024.
Each of Mr. William Lewis, P.Geo., of Micon International Limited and Alan J. San Martin, MAusIMM(CP), of Micon International Limited (i) has reviewed and validated the 2024 Trixie MRE, (ii) is considered to be independent of the Company for purposes of Section 1.5 of NI 43-101, and (iii) is a "qualified person" within

The mineral resources were estimated using the Canadian Institute of Mining ("CIM"), Metallurgy and Petroleum's "CIM Definition Standards on Mineral Resources and Mineral Reserves" adopted by the CIM council.

and Mineral Reserves" adopted by the CIM council.

Mineral resources are reported when they are within potentially mineable shapes derived from a stope optimizer algorithm, assuming an underground longhole stoping mining method with stopes of 6.1 m x 6.1 m x minimum 1.5 m dimensions.

Mineral resources that are not mineral reserves do not have demonstrated economic viability.

Geologic modelling was completed by Osisko Development modeling geologist Jody Laing, P.Geo, using Leapfrog Geo software. The 2024 Trixie MRE was completed by Osisko Development chief resource geologist, Daniel Downton, P.Geo using Datamine Studio RM 2.0 software. William Lewis and Alan J. San Martin of Micon International Limited independently reviewed and validated the mineral resource model.

The estimate is reported for an underground mining scenario and with USD assumptions. The cut-off grade of 4.32 g/t Au was calculated using a gold price of US\$1,750/oz, a CAD:USD exchange rate of 1.30; total mining, processing and G&A costs of US\$168.04/imperial ton; a refining cost of US\$2.65/ounce; a combined royalty of 4.50%; and an average metallurgical gold recovery of 80%.

The stope optimizer algorithm evaluated the resources based on a gold equivalent grade which incorporates the silver grade estimate and assumes a silver price of



PHILIP RABENOK, VICE PRESIDENT, INVESTOR RELATIONS

prabenok@osiskodev.com | +1 (437) 423 3644

ODV NYSE TSXV | osiskodev.com

Mining for Generations.